


Contraction and the state of with the state with a state of the state of

$L D \overline{\Lambda} D E S   G N$	Camera Location (OS Grid Reference):	355635 E 684221 N	Horizontal Field of View:	90° (Cylindrical projection)	Photo Date / Time:	23/08/2023
	Ground Level (mAOD):	179.7m	Paper Size:	841mm x 297mm (Half A1)	Camera Model and Sensor Format:	Canon EOS
	Direction of View: bearing from North (0°):	174°	Enlargement Factor:	96%	Lens Make, Model and Focal Length:	Sigma 50mr
	Nearest Turbine:	25.9km, T11	Visualisation Type:	Type 2	Height of Camera Lens above Ground (mAOD):	1.5m









the state

Wireline drawing - left to right: Fallago Rig (23.1km), Glenburnie (25.9km), Dun Law I and II (26.9km), Keith Hill (25.5km), Toddleburn (31.8km), Pogbie I and II (26.0km)

L D Ā D E S I G N	Camera Location (OS Grid Reference):	355635 E 684221 N	Horizontal Field of View:	53.5° (Planar projection)	Photo Date / Time:	N/A
	Ground Level (mAOD):	179.7m	Paper Size:	841mm x 297mm (Half A1)	Camera Model and Sensor Format:	N/A
	Direction of View: bearing from North (0°):	181°	Enlargement Factor:	150%	Lens Make, Model and Focal Length:	N/A
	Nearest Turbine:	25.9km, T11	Visualisation Type:	Туре 2	Height of Camera Lens above Ground (mAOD):	1.5m

11	10 812 6	975	513	14 15	16
1	1 111	1.1	1.1	1.1	1
1.1	1.111	1.1	1.1	1.1	1.1
1.00	1 I I I I	1.1	1.1	1.1	1.1
1.1	1.111	1.1	1.1	1.1	1.1
1	1.111	1.1	1.1	1.1	1
1	1 I I I I	1 I I	1.1	1.1	1.1
1.1	1 111	- I - I	1.1	1.1	1.1
1	1 111	1 1	1.1	1.1	1
1	1 111	1.1	1.1	1.1	1
1	1 111	1 1	1.1		I

## m the the here the

Hub / Blade tip height: 135/220m Turbines (Left-Right): 11,10,8,12,6,9,7,5,13,14,15,16 Lit turbines (Left- 11,8,5,13,16 Right):

This wireframe is based upon Nextmap25 data with spot heights at 25m intervals and does not precisely model small scale changes in landform or sharp breaks in slope. The wireframe model does not allow for the screening effects of vegetation or buildings. The model of turbine shown is similar to that proposed for the development.



COPYRIGHT Ordnance Survey material by permission of Ordnance Survey on behalf of the Controller of Her Majesty's Stationery Office © Crown Copyright, All rights reserved. 2025 Reference number AC0000808122.



To be viewed at comfortable arm's len

PROJECT TITLE GLENBURNIE WIND FARM FIGURE AEI FIGURE 6.28

DRAWING TITLE Viewpoint 15 - North Berwick Law

DWG.NO. 6.28\_VP15\_WL DATE 31/03/2025 Sheet 1 of 1